





























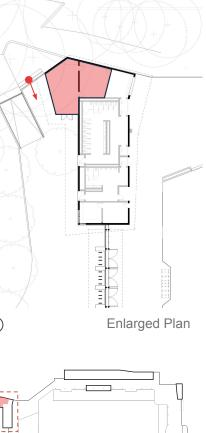
Cafe - Exterior Activation



Key Plan

Cafe - Exterior Activation



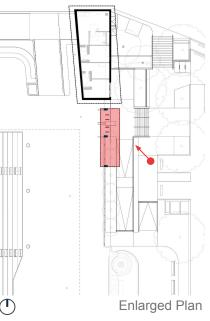


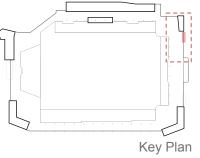


Representation Only - Subject to Change

Northeast Entry Gate



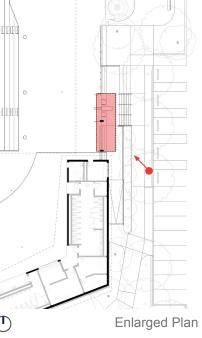


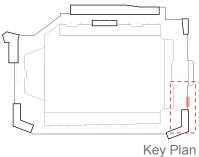


Representation Only - Subject to Change

Southeast Entry Gate







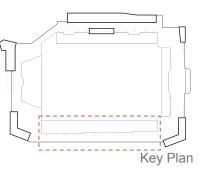
Representation Only - Subject to Change

Restored Memorial Fountains

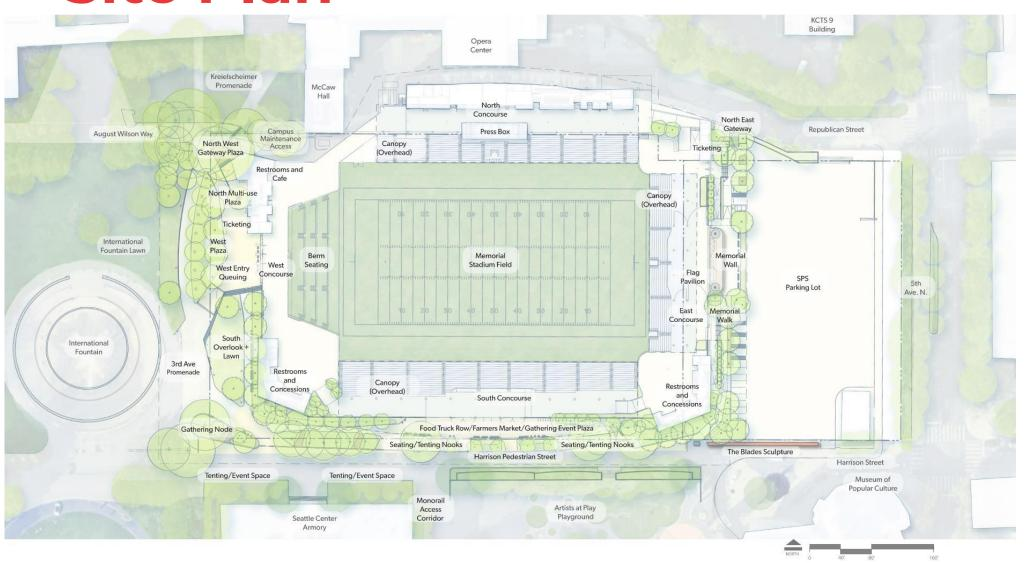


Harrison St. Feature Canopy Activation





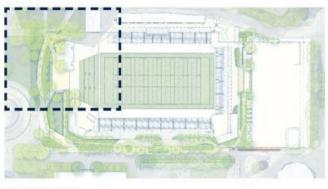
Site Plan



Kreielscheimer Promenade McCaw North August Wilson Way Gateway +108.5 Maintenance Restrooms and +113 International Fountain Lawn Concourse Seating Gate Promenade

North West District Enlargement

Northwest Site Plan



KEY PLAN



Existing: North West Field Looking South East



M L B E D



Existing: August Wilson Way and 3rd Ave Intersection Looking South



Proposed: August Wilson Way and 3rd Ave Intersection Looking South



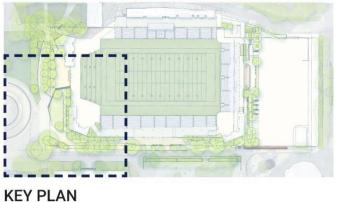
Existing: 3rd Avenue Looking South



Proposed: West Entry Plaza Looking South


Ticketing International milanian Fountain Lawn Seating Concourse Gate mituntin +108 International +117 Fountain South Overlook + Lawn Restrooms and Concessions Canopy (above 3rd Ave Promenade +116.7 Gathering Node Gateway +122.5 +119.5 Seattle Center

Southwest Site Plan





Existing: International Fountain Looking North East



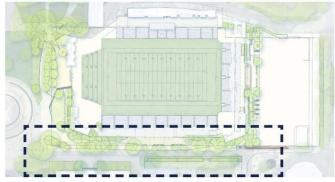
Proposed: International Fountain Looking North East



Existing: Corner of 3rd Avenue Promenade And Harrison Street Looking North

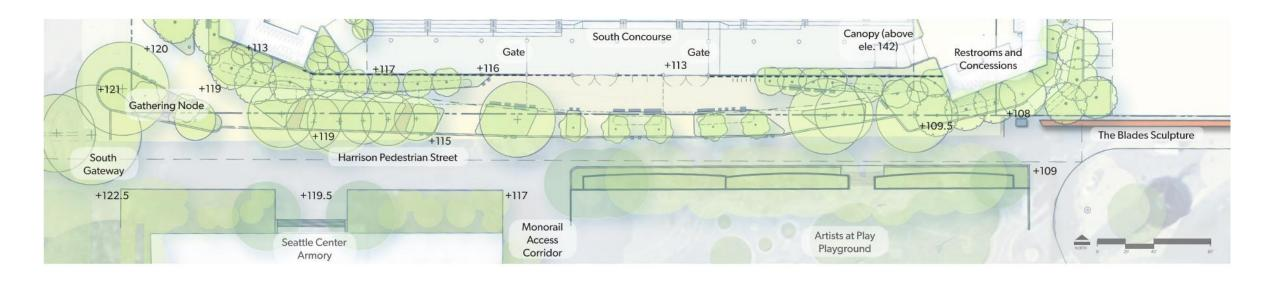


Proposed: West Lawn Looking North



KEY PLAN

South Site Plan






Existing: Harrison Street Looking At International Fountain



Proposed: Harrison Street Looking At International Fountain



Existing: Artists At Play Looking North



Proposed: Artists At Play Looking North



Existing: Harrison Street Looking West




Proposed: Harrison Street Looking West

M L B E D



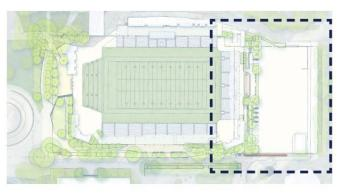
Existing: South East Harrison Street Looking North West



Proposed: South East Harrison Street Looking North West

Field Entry Republican Street +108 Memorial Wall Flag Pavilion +105 East Concourse SPS Parking Lot 5th Ave. N. Canopy (above Memorial ele. 129) +110 Restrooms and Concessions +103 The Blades Sculpture Harrison Street Museum of Popular Culture

East Site Plan



KEY PLAN



Existing: East Parking Lot Looking South



Proposed: East Parking Lot Looking South



Existing: Memorial Wall Looking West



Proposed: Memorial Wall Looking West

M L B B C C



Existing: Memorial Stadium Parking Lot Looking Southwest



Proposed: Memorial Stadium Parking Lot Looking Southwest